

**Wildlife and Countryside Act 1981
Section 53**

**County of Lincoln – Parts of Lindsey
(Glanford Brigg) Definitive Map and
Statement**

**Definitive Map Modification (Public
Footpath 17, West Halton) Order 2005(2)**



Wildlife and Countryside Act 1981

County of Lincoln – Parts of Lindsey (Glanford Brigg) Definitive Map and Statement

Definitive Map Modification (Public Footpath 17, West Halton) Order 2005(2)

This order is made by North Lincolnshire Council under section 53(2)(a) of the Wildlife and Countryside Act 1981 ("the Act") because it appears to that authority that the County of Lincoln – Parts of Lindsey (Glanford Brigg) Definitive Map and Statement require modification in consequence of the occurrence of an event specified in section 53(3)(a)(iii) – namely, the coming into operation of any enactment or instrument, or any other event, whereby a new right of way has been created over land in the area to which the new map relates, being a right of way such that the land over which the right subsists is a public path – of the Act.

1. For the purposes of this order the relevant date is 14th November 2005.
2. The County of Lincoln – Parts of Lindsey (Glanford Brigg) Definitive Map and Statement shall be modified as described in Part 1 and Part 2 of the Schedule and shown on the map attached to the order.
3. This order shall take effect on the date it is made and may be cited as the "Definitive Map Modification (Public Footpath 17, West Halton) Order 2005(2)".

SCHEDULE

PART 1

Modification of Definitive Map

Description of path to be added

A – B, as indicated on the map: An approximately 930-metre-long footpath of a minimum width of 1.2 metres commencing at its junction with Winterringham Lane or Public Footpath 313 at grid reference SE9126221329 and proceeding in a northerly direction over a track of a width of about two metres largely bounded east and west by fields and for its most northerly approximately 380 metres also by a drain on its eastern edge to its junction with Public Footpath 6 at grid reference SE9118822232.


PART 2

Modification of Definitive Statement

Variation of particulars of path


An approximately 930-metre-long footpath of a minimum width of 1.2 metres commencing at its junction with Winteringham Lane or Public Footpath 313 at grid reference SE9126221329 and proceeding in a northerly direction over a track of a width of about two metres largely bounded east and west by fields and for its most northerly approximately 380 metres also by a drain on its eastern edge to its junction with Public Footpath 6 at grid reference SE91 18822232.

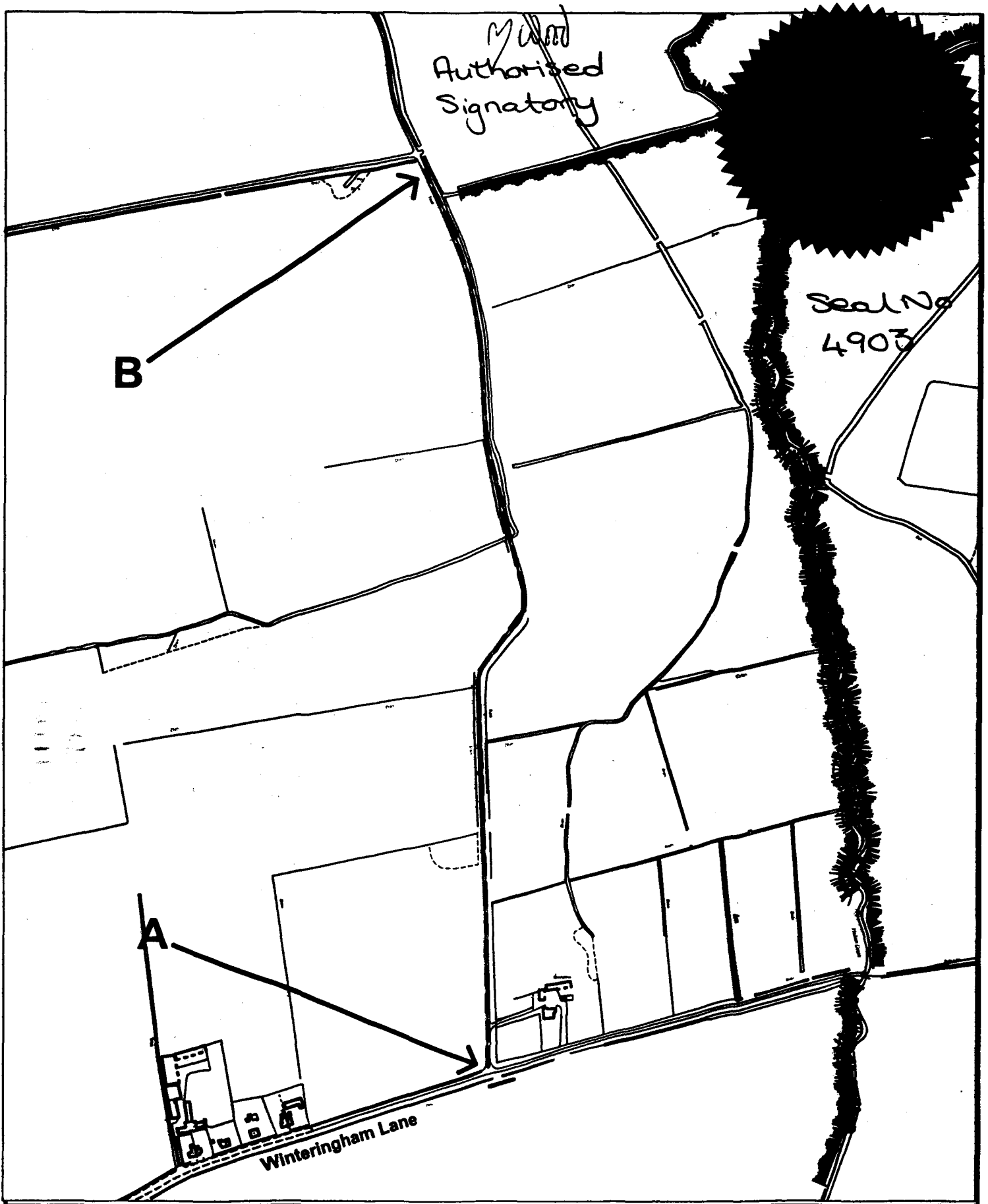
The COMMON SEAL of
NORTH LINCOLNSHIRE COUNCIL
was hereunto affixed
in the presence of:


(authorised signatory)

Dated: 14th December 2005

Seal Number: 4903





Drawing Title: West Halton FP17 Creation

Drawn by: CTW

Scale: 1:5,000

Date: 01/12/2005



Based upon the Ordnance Survey mapping with the permission of Ordnance Survey on behalf of the Controller of Her Majesty's Stationery Office.
© Crown Copyright.

Unauthorised reproduction infringes Crown Copyright and may lead to prosecution or civil proceedings.

NORTH LINCOLNSHIRE COUNCIL 100013349 2005



Planning and
Regeneration Service
Head of Service,

T Lyman BSc(Hons), DipTP, MRTPI

The Ordnance Survey map data included within this publication is provided by North Lincolnshire Council under license from Ordnance Survey in order to fulfil its public function to act as a planning authority. Persons viewing this mapping should contact Ordnance Survey copyright for advice where they wish to license Ordnance Survey map data for their own use.